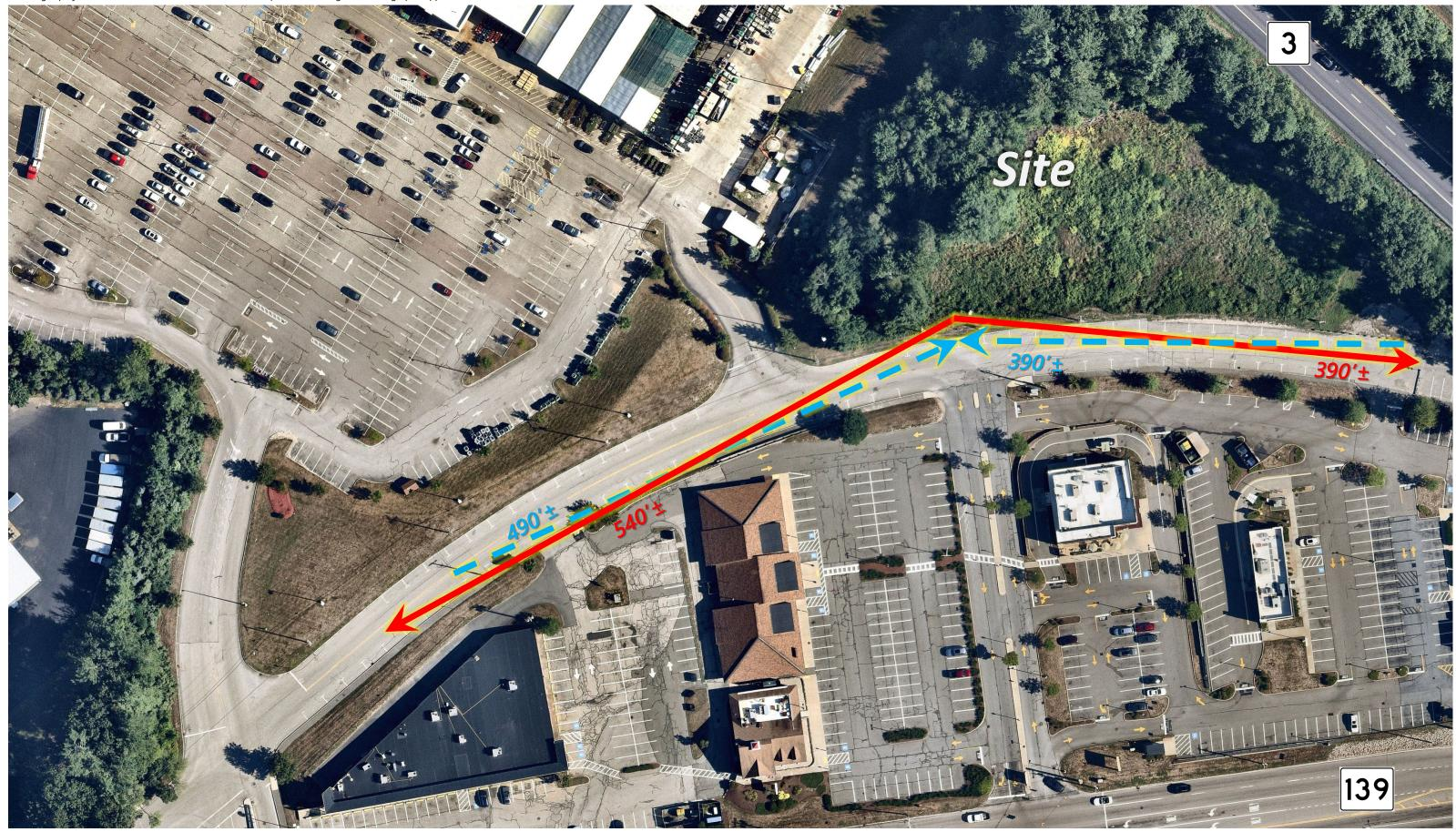

\\vhb\gbl\proj\Wat-TS\15831.00 SDG Traffic Pembroke\Graphics\SLIDES\sight distance graphics.pptx



Source: Image obtained from $\ensuremath{\mathbb{C}}$ Nearmap 2023 (Imagery date July 30, 2022) $\ensuremath{\mathbb{C}}$ 2023 Nearmap.



= stopping sight distance



Sight distance Westerly Site Driveway Self Storage Building – SDG Development, LLC Pembroke, Massachusetts

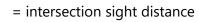
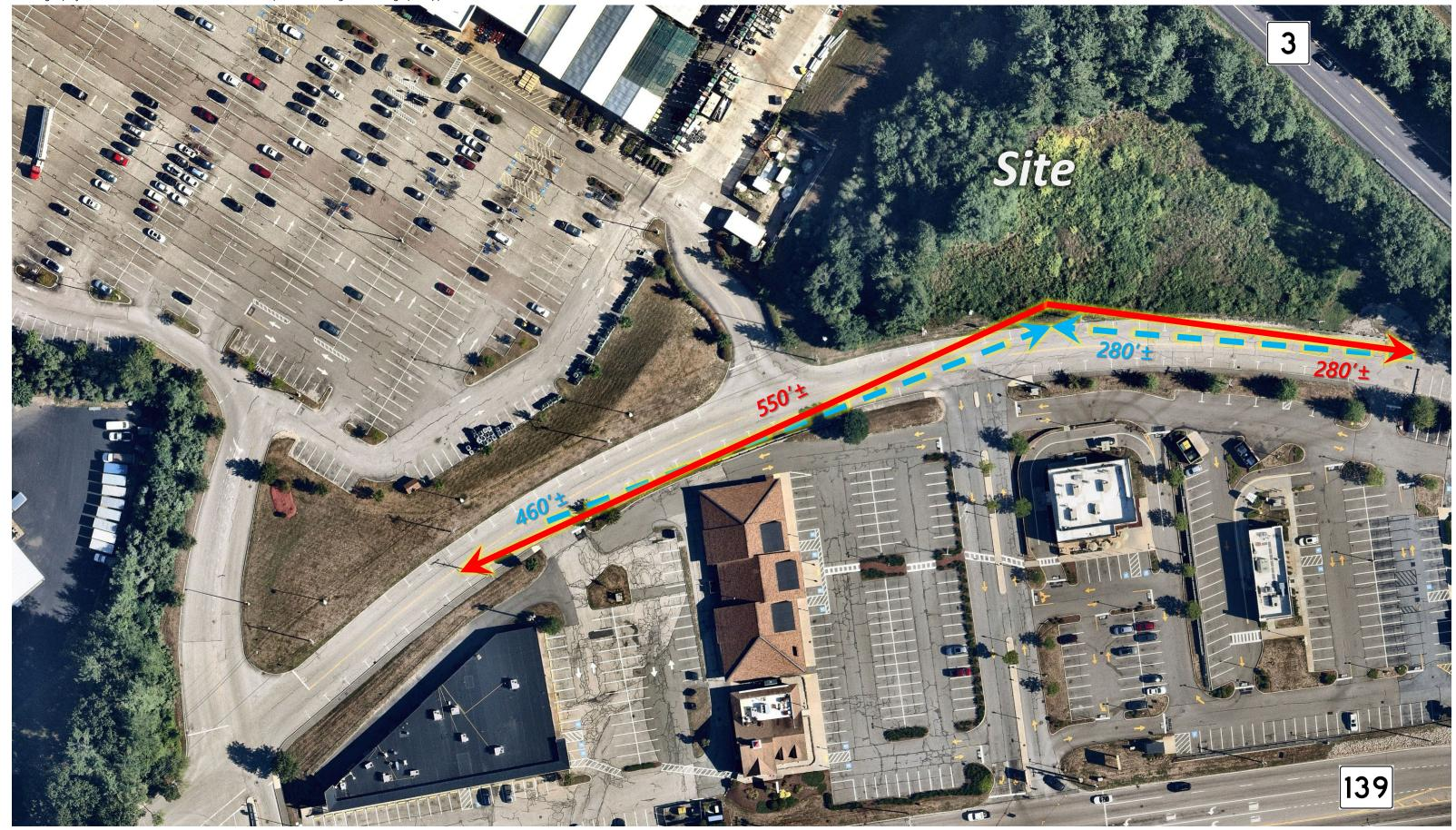





Figure A-1

\\vhb\gbl\proj\Wat-TS\15831.00 SDG Traffic Pembroke\Graphics\SLIDES\sight distance graphics.pptx



Source: Image obtained from $\ensuremath{\mathbb{C}}$ Nearmap 2023 (Imagery date July 30, 2022) $\ensuremath{\mathbb{C}}$ 2023 Nearmap.



= stopping sight distance



Sight distance Center Site Driveway Self Storage Building – SDG Development, LLC Pembroke, Massachusetts







Figure A-2

\\vhb\gbl\proj\Wat-TS\15831.00 SDG Traffic Pembroke\Graphics\SLIDES\sight distance graphics.pptx



Source: Image obtained from $\ensuremath{\mathbb{C}}$ Nearmap 2023 (Imagery date July 30, 2022) $\ensuremath{\mathbb{C}}$ 2023 Nearmap.



= stopping sight distance



Sight distance Easterly Site Driveway Self Storage Building – SDG Development, LLC Pembroke, Massachusetts

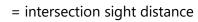




Figure A-3